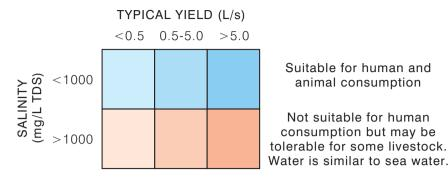
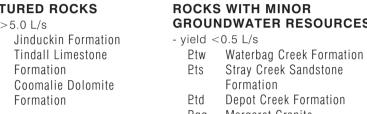


WATER RESOURCES MAP of BATCHELOR

GROUNDWATER SALINITY and YIELD



For further information contact: Manager, Water Resources, Natural Systems Division, Conservation and Natural Resources Group, Department of Infrastructure, Planning and Environment. Ph. (08) 8999 3606, Fax. (08) 8999 3666



FRACTURED WEATHERED **ROCKS WITH MINOR GROUNDWATER RESOURCES**

- Egg Margaret Granite
- Pfb Burrell Creek Formation Pso Mount Bonnie Formation Esg Gerrowie Tuff Formation Epd Mount Deane Volcanic
- Ppw Wildman Siltstone Formation Ppa Acacia Gap Member Edz Zamu Dolerite Pwt Well Tree Metamorphics
 - Pws Sweets Member Ar Rum Jungle Complex Aw Waterhouse Complex

FINNISS	Geological formation boundary Surface water catchment divide Surfacewater catchment name
1 11414133	Water bore
	- Water sore
	Dam or water-hole
	Major road
	Secondary road
	Minor road
	Property boundary
	Landing ground
	Municipal / Shire boundary
	Park / reserve boundary Gas pipeline
	Proposed railway



Black numbered lines are 10000 metre intervals of the Map Grid of Australia (MGA), Zone 52

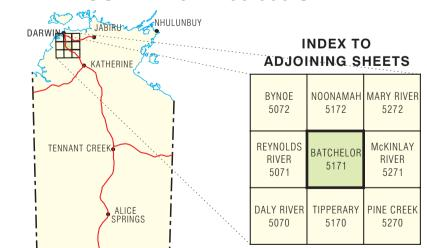
Hydrogeology by M. N. Verma, Cartography by L. Fritz, Project coordination by P. Jolly, Natural Systems Division, Conservation and Natural Resources Group,

Prepared and produced by the Conservation and Natural Resources Group, Department of Infrastructure, Planning and Environment, Northern Territory of Australia.

EDITION 2 - APRIL 2004

Design File: Batchelor100k_Wrs_52m

MAP LOCALITY & 1:100 000 SHEET INDEX



This product and all material forming part of it is copyright belonging to the Northern Territory of Australia. You may use this material for your personal, non-commercial use or use it within your organisation for non-commercial purposes, provided that an appropriate acknowledgement is made and the material is not altered in any way. Subject to the fair dealing provisions of the Copyright Act 1968, you must not make any other use of this product (including copying or reproducing it or part of it in any way) unless you have the written permission of the Northern Territory of Australia to do so.

The Northern Territory of Australia does not warrant that the product or any part of it is correct or complete and will not be liable for any loss damage or injury suffered by any person as a result of its inaccuracy or incompleteness.

